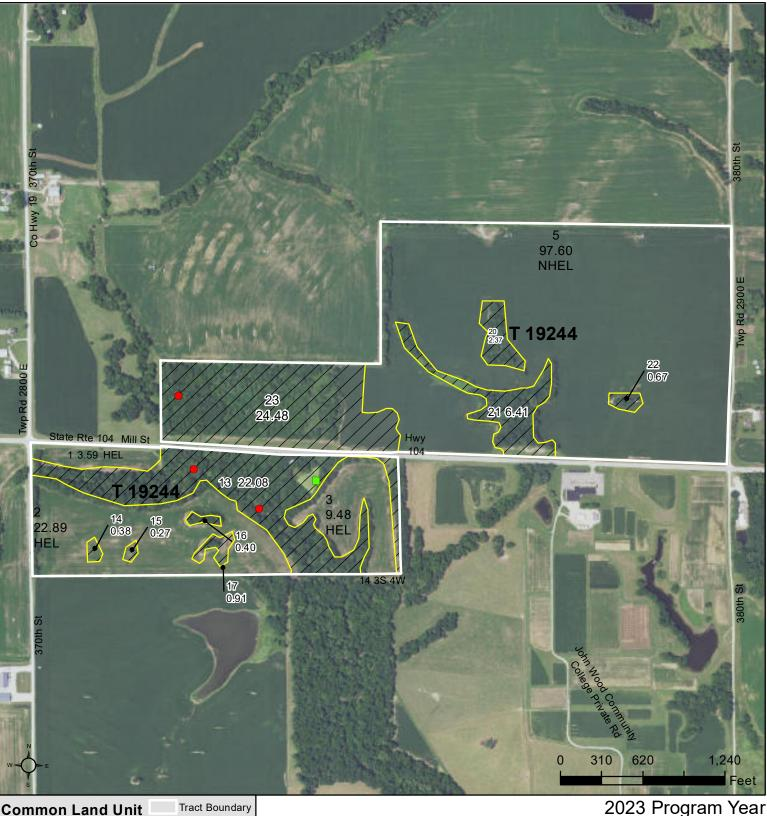
USDA United States Department of Agriculture Pike County, Illinois



Non-Cropland Roads

Wetland Determination Identifiers

- Restricted Use
- Limited Restrictions
- Exempt from Conservation
- Compliance Provisions

Tract Cropland Total: 133.56 acres

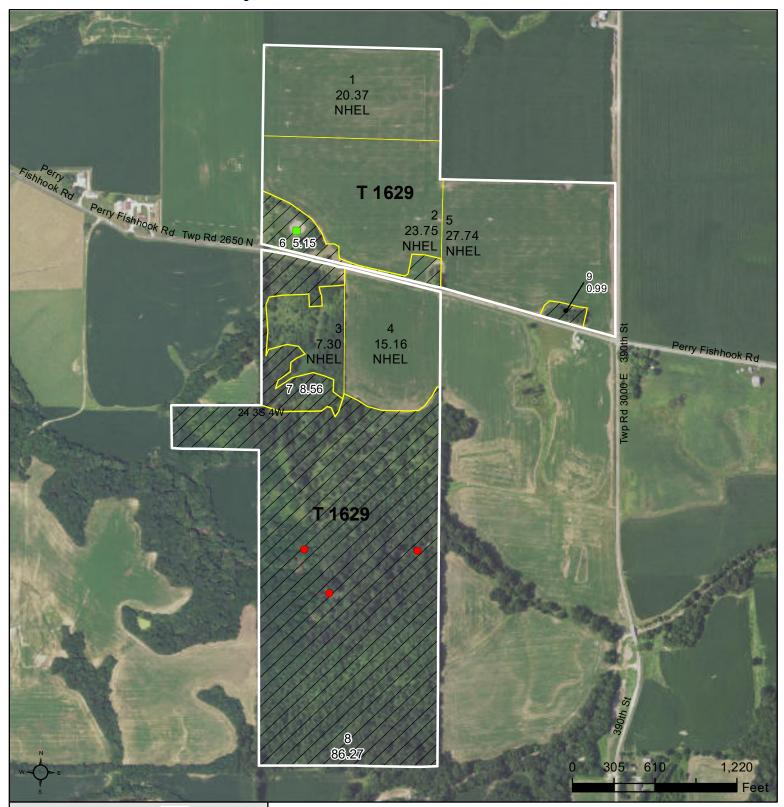
Map Created October 12, 2022

Farm 8304

Tract 19244

United States Department of Agriculture (USDA) Farm Service Agency (FSA) maps are for FSA Program administration only. This map does not represent a legal survey or reflect actual ownership; rather it depicts the information provided directly from the producer and/or National Agricultural Imagery Program (NAIP) imagery. The producer accepts the data 'as is' and assumes all risks associated with its use. USDA-FSA assumes no responsibility for actual or consequential damage incurred as a result of any user's reliance on this data outside FSA Programs. Wetland identifiers do not represent the size, shape, or specific determination of the area. Refer to your original determination (CPA-026 and attached maps) for exact boundaries and determinations or contact USDA Natural Resources Conservation Service (NRCS).

United States Department of Agriculture Pike County, Illinois



Common Land Unit Tract Boundary

Wetland Determination Identifiers

- Restricted Use
- Limited Restrictions
- Exempt from Conservation
- Compliance Provisions

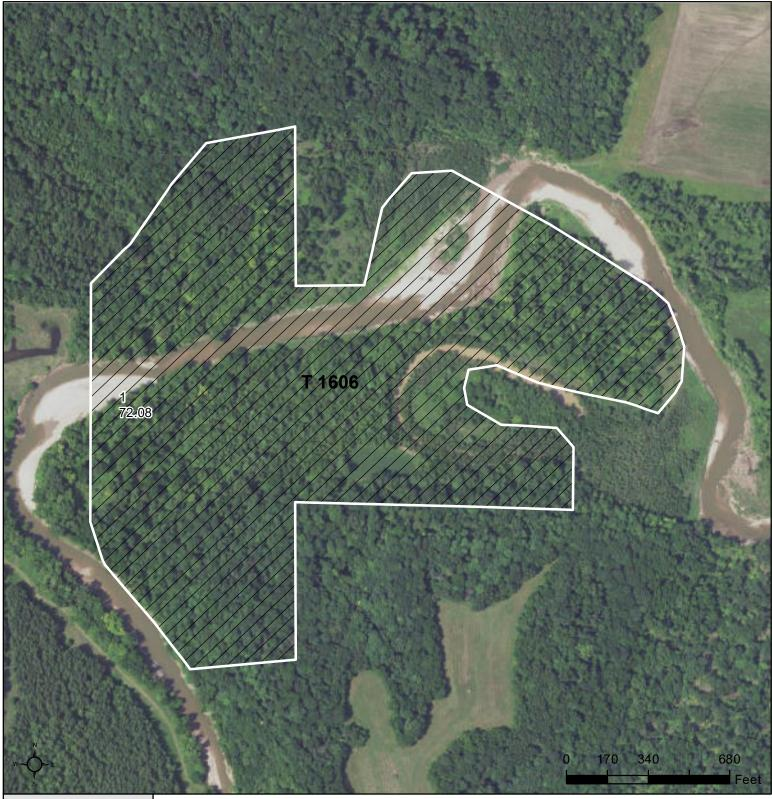
Tract Cropland Total: 94.32 acres

United States Department of Agriculture (USDA) Farm Service Agency (FSA) maps are for FSA Program administration only. This map does not represent a legal survey or reflect actual ownership; rather it depicts the information provided directly from the producer and/or National Agricultural Imagery Program (NAIP) imagery. The producer accepts the data 'as is' and assumes all risks associated with its use. USDA-FSA assumes no responsibility for actual or consequential damage incurred as a result of any user's reliance on this data outside FSA Programs. Wetland identifiers do not represent the size, shape, or specific determination of the area. Refer to your original determination (CPA-026 and attached maps) for exact boundaries and determinations or contact USDA Natural Resources Conservation Service (NRCS).

2023 Program Year Map Created October 12, 2022

> Farm **8304** Tract **1629**





Common Land Unit

Non-Cropland Tract Boundary

Wetland Determination Identifiers

- Restricted Use
- Limited Restrictions
- Exempt from Conservation
- Compliance Provisions

Tract Cropland Total: 0.00 acres

United States Department of Agriculture (USDA) Farm Service Agency (FSA) maps are for FSA Program administration only. This map does not represent a legal survey or reflect actual ownership; rather it depicts the information provided directly from the producer and/or National Agricultural Imagery Program (NAIP) imagery. The producer accepts the data 'as is' and assumes all risks associated with its use. USDA-FSA assumes no responsibility for actual or consequential damage incurred as a result of any user's reliance on this data outside FSA Programs. Wetland identifiers do not represent the size, shape, or specific determination of the area. Refer to your original determination (CPA-026 and attached maps) for exact boundaries and determinations or contact USDA Natural Resources Conservation Service (NRCS).

2023 Program Year Map Created October 12, 2022

> Farm **8304** Tract **1606**

ILLINOIS PIKE

Form: FSA-156EZ

See Page 3 for non-discriminatory Statements.

Operator Name	:
CRP Contract Number(s)	: None
Recon ID	: 17-149-2012-238
Transferred From	: None
ARCPLC G/I/F Eligibility	: Eligible

Farm Service Agency	Prepared :	9/13/23	4:19 PM	CST
Abbreviated 156 Farm Record	Crop Year :	2023		

	Farm Land Data								
Farmland	Cropland	DCP Cropland	WBP	EWP	WRP	GRP	Sugarcane	Farm Status	Number Of Tracts
458.90	227.88	227.88	0.00	0.00	0.00	0.00	0.0	Active	3
State Conservation	Other Conservation	Effective DCP	Cropland	Double	Cropped	CRP	MPL	DCP Ag.Rel. Activity	SOD
0.00	0.00	227.8	8	0.	00	0.00	0.00	0.00	0.00

United States Department of Agriculture

USDA

	Crop Election Choice					
ARC Individual ARC County Price Loss Coverage						
	None	SOYBN	WHEAT, CORN			

DCP Crop Data					
Crop Name	Base Acres	CCC-505 CRP Reduction Acres	PLC Yield	HIP	
Wheat	12.70	0.00	40		
Corn	82.16	0.00	95		
Soybeans	60.54	0.00	31	0	
TOTAL	155.40	0.00	•	•	

NOTES

Tract Number	: 1606
Description	: O 1 BUCKHORN SEC 35 BROWN COUNTY
FSA Physical Location	: ILLINOIS/BROWN
ANSI Physical Location	: ILLINOIS/BROWN
BIA Unit Range Number	:
HEL Status	: HEL determinations not completed for all fields on the tract
Wetland Status	: Tract contains a wetland or farmed wetland
WL Violations	: None
Owners	:
Other Producers	: None
Recon ID	: None

	Tract Land Data						
Farm Land	Cropland	DCP Cropland	WBP	EWP	WRP	GRP	Sugarcane
72.08	0.00	0.00	0.00	0.00	0.00	0.00	0.0

FARM: 8304

PIKE

Form: FSA-156EZ



United States Department of Agriculture Farm Service Agency FARM: 8304 Prepared: 9/13/23 4:19 PM CST Crop Year: 2023

Abbreviated 156 Farm Record

Tract 16	06 Conti	nued
----------	----------	------

State Conservation	Other Conservation	Effective DCP Cropland	Double Cropped	CRP	MPL	DCP Ag. Rel Activity	SOD
0.00	0.00	0.00	0.00	0.00	0.00	0.00	0.00

DCP Crop Data				
Crop Name	Base Acres	CCC-505 CRP Reduction Acres	PLC Yield	

NOTES

Tract Number	: 1629
Description	: O 3 FAIRMOUNT SEC 24
FSA Physical Location	: ILLINOIS/PIKE
ANSI Physical Location	: ILLINOIS/PIKE
BIA Unit Range Number	:
HEL Status	: NHEL: No agricultural commodity planted on undetermined fields
Wetland Status	: Tract contains a wetland or farmed wetland
WL Violations	: None
Owners	:
Other Producers	: None
Recon ID	: None

Tract Land Data DCP Cropland WBP EWP WRP GRP Sugarcane Farm Land Cropland 195.29 94.32 94.32 0.00 0.00 0.00 0.00 0.0 State Other Effective DCP Cropland **Double Cropped** CRP MPL DCP Ag. Rel Activity SOD Conservation Conservation 0.00 0.00 94.32 0.00 0.00 0.00 0.00 0.00

DCP Crop Data					
Crop Name	Base Acres	CCC-505 CRP Reduction Acres	PLC Yield		
Wheat	5.26	0.00	40		
Corn	34.01	0.00	95		
Soybeans	25.06	0.00	31		
TOTAL					

NOTES

ILLINOIS

PIKE

Form: FSA-156EZ



United States Department of Agriculture Farm Service Agency

FARM : 8304 Prepared : 9/13/23 4:19 PM CST Crop Year : 2023 2023

Abbreviated 156 Farm Record

Tract Number	:	19244		
Description	:	Fairmount Sec 14		
FSA Physical Location	:	ILLINOIS/PIKE		
ANSI Physical Location	:	ILLINOIS/PIKE		
BIA Unit Range Number	:			
HEL Status	:	HEL field on tract. Conservation system being actively applied		
Wetland Status	:	Tract contains a wetland or farmed wetland		
WL Violations	:	None		
Owners	:			
Other Producers	:	None		
Recon ID	:	17-149-2012-237		

Tract Land Data									
Farm Land	Cropland	DCP Cropland	WBP	EWP	WRP	GRP	Sugarcane		
191.53	133.56	133.56	0.00	0.00	0.00	0.00	0.0		
State Conservation	Other Conservation	Effective DCP Cropland	Double Cropped	CRP	MPL	DCP Ag. Rel Activity	SOD		
0.00	0.00	133.56	0.00	0.00	0.00	0.00	0.00		

DCP Crop Data							
Crop Name	Base Acres	CCC-505 CRP Reduction Acres	PLC Yield				
Wheat	7.44	0.00	40				
Corn	48.15	0.00	95				
Soybeans	35.48	0.00	31				
TOTAL	91.07	0.00	·				

NOTES

In accordance with Federal civil rights law and U.S. Department of Agriculture (USDA) civil rights regulations and policies, the USDA, its Agencies, offices, and employees, and institutions participating in or administering USDA programs are prohibited from discriminating based on race, color, national origin, religion, sex, gender identity (including gender expression), sexual orientation, disability, age, marital status, family/parental status, income derived from a public assistance program, political beliefs, or reprisal or retaliation for prior civil rights activity, in any program or activity conducted or funded by USDA (not all bases apply to all programs). Remedies and complaint filing deadlines vary by program or incident.

Persons with disabilities who require alternative means of communication for program information (e.g., Braille, large print, audiotape, American Sign Language, etc.) should contact the responsible Agency or USDA's TARGET Center at (202) 720-2600 (voice and TTY) or contact USDA through the Federal Relay Service at (800) 877-8339. Additionally, program information may be made available in languages other than English.

To file a program discrimination complaint, complete the USDA Program Discrimination Complaint Form, AD-3027, found online at http://www.ascr.usda.gov/complaint_filing_cust.html and at any USDA office or write a letter addressed to USDA and provide in the letter all of the information requested in the form. To request a copy of the complaint form, call (866) 632-9992. Submit your completed form or letter to USDA by: (1) mail: U.S. Department of Agriculture Office of the Assistant Secretary for Civil Rights 1400 Independence Avenue, SW Washington, D.C. 20250-9410; (2) fax: (202) 690-7442; or (3) e-mail: program.intake@usda.gov.